BUILDING-STRUCTURE INVENTORY FORM


DIVISION FOR HISTORIC PRESERVATION NEW YORK STATE PARKS AND RECREATION ALBANY, NEW YORK (518) 474-0479

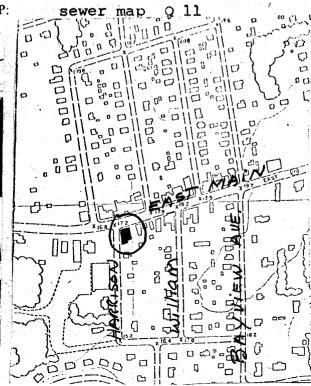
	11 - /
FOR OFFICE USE ONLY	7 44 /
UNIQUE SITE NO. 103-05-025	
QUAD	
SERIES	11111
NEG. NO	JUN 21 1977

DATE: 2 September 1976 YOUR NAME: Town of Islip
Town Hall YOUR ADDRESS: 655 Main Street TELEPHONE: 516 581-2000
Islip, L.I., N.Y. 11751
ORGANIZATION (if any): Department of Planning, Housing & Development 655 Main Street 516 581-2000

* * * * * * * * * * * * * * * * * * * *
IDENTIFICATION
1. BUILDING NAME(S): 100 West Main Street (Bendernagel Assoc., Real Estate
2 COUNTY Suffolk fow CITY Islip VILLAGE East Islip
3. STREET LOCATION: 100 W. Main St., SE corner Main & Harrison Ave.
4. OWNERSHIP: a. public b. private 5. PRESENT OWNER: Mr. Bendernagel ADDRESS:
6. USE: Original: Bank Present: Real Estate and Legal offices
7. ACCESSIBILITY TO PUBLIC: Exterior visible from public road: Yes X No \(\square\$
Interior accessible: Explain
DESCRIPTION DESCRIPTION
8. BUILDING a. clapboard b. stone c. brick d. board and batten
MATERIAL: e. cobblestone f. shingles g. stucco other:
9. STRUCTURAL a. wood frame with interlocking joints
SYSTEM: b. wood frame with light members \square
(if known) c. masonry load bearing walls
d. metal (explain)
e. other
10. CONDITION: a. excellent b. good c. fair d. deteriorated
11. INTEGRITY: a. original site \(\subseteq \) b. moved \(\subseteq \) if so, when?
c. list major alterations and dates (if known):
POLL ISL-BANI-T-7

NEGATIVE II-9





14.	THREATS TO BUILDING: a. none known b. zoning c. roads c. deterioration e. deterioration	
	f. other:	
15.	RELATED OUTBUILDINGS AND PROPERTY:	
	a. barn □ b. carriage house □ c. garage □	
	d. privy \square e. shed \square f. greenhouse \square	
	g. shop h. gardens l	
	g. shop h. gardens i. landscape features:	
	j. other:	
1.0	SURROUNDINGS OF THE BUILDING (check more than one if necessary):	
16.	SURROUNDINGS OF THE BUILDING (check more than one in necessary).	
	a. open land . b. woodland .	1
	c. scattered buildings \square	
	d. densely built-up 🗷 e. commercial 🗓	
	f. industrial 🔲 g. residential 🕊	
ę	h. other:	ţ.
177	INTERPRETATION OF BUILDING AND CUID DOLL BUILDING	
17.	INTERRELATIONSHIP OF BUILDING AND SURROUNDINGS:	
O-1:	(Indicate if building or structure is in an historic district)	
	cture forms the West boundary of a business district on Main Street,	
East	Islip.	
18.	OTHER NOTABLE FEATURES OF BUILDING AND SITE (including interior features if known):	
	ory Mediterranean Revival style structure; arcades with balconies ab	
உரை ப	or a mean person mean and points principals, ar cares aron parconnes en	
- 1	a see sidle on side of from the dear which arranged mastered in a help on to a	
	e on either side of front door with curved protruding balconies;	
	e on either side of front door with curved protruding balconies; relief plaster sculpture over entrance.	
Low	relief plaster sculpture over entrance.	
Low Sign	relief plaster sculpture over entrance.	
Low Sign	relief plaster sculpture over entrance.	
Low Sign	relief plaster sculpture over entrance. NIFICANCE DATE OF INITIAL CONSTRUCTION: 1925	
Low Sign	relief plaster sculpture over entrance.	
Low Sign	relief plaster sculpture over entrance. NIFICANCE DATE OF INITIAL CONSTRUCTION: 1925	
Low Sign	relief plaster sculpture over entrance. NIFICANCE DATE OF INITIAL CONSTRUCTION: 1925 ARCHITECT:	
Low Sign	relief plaster sculpture over entrance. NIFICANCE DATE OF INITIAL CONSTRUCTION: 1925. ARCHITECT: BUILDER:	
SIGN 19.	relief plaster sculpture over entrance. NIFICANCE DATE OF INITIAL CONSTRUCTION: 1925 ARCHITECT: BUILDER: East	
SIGN 19.	relief plaster sculpture over entrance. NIFICANCE DATE OF INITIAL CONSTRUCTION: 1925 ARCHITECT: BUILDER: HISTORICAL AND ARCHITECTURAL MAPORTANCE:	
SIGN 19.	relief plaster sculpture over entrance. NIFICANCE DATE OF INITIAL CONSTRUCTION: 1925 ARCHITECT: BUILDER: East HISTORICAL AND ARCHITECTURAL IMPORTANCE: First National Bank of Islip	
SIGN 19.	NIFICANCE DATE OF INITIAL CONSTRUCTION: 1925 ARCHITECT: BUILDER: HISTORICAL AND ARCHITECTURAL IMPORTANCE: First National Bank of Islip 1961-June 1967: East Islip Public Library	
SIGN 19.	NIFICANCE DATE OF INITIAL CONSTRUCTION: 1925 ARCHITECT: BUILDER: HISTORICAL AND ARCHITECTURAL IMPORTANCE: : First National Bank of Islip 1961-June 1967: East Islip Public Library rding to present owner, William Bendernagel, structure has been used	
SIGN 19.	NIFICANCE DATE OF INITIAL CONSTRUCTION: 1925 ARCHITECT: BUILDER: HISTORICAL AND ARCHITECTURAL IMPORTANCE: : First National Bank of Islip 1961-June 1967: East Islip Public Library rding to present owner, William Bendernagel, structure has been used	
SIGN 19.	NIFICANCE DATE OF INITIAL CONSTRUCTION: BUILDER: East HISTORICAL AND ARCHITECTURAL IMPORTANCE: : First National Bank of Islip 1961-June 1967: East Islip Public Library rding to present owner, William Bendernagel, structure has been used First National Bank of East Islip; Men's Club on 2nd floor;	
SIGN 19. 20. 1925 June Accos	NIFICANCE DATE OF INITIAL CONSTRUCTION: 1925 ARCHITECT: BUILDER: East HISTORICAL AND ARCHITECTURAL MPORTANCE: : First National Bank of Islip 1961-June 1967: East Islip Public Library rding to present owner, William Bendernagel, structure has been used First National Bank of East Islip; Men's Club on 2nd floor; Wixa Pond Art League; Library; offices.	
SIGN 19. 20. 1925 June Acco:	NIFICANCE DATE OF INITIAL CONSTRUCTION: BUILDER: BUILDER: East HISTORICAL AND ARCHITECTURAL MPORTANCE: : First National Bank of Islip 1961-June 1967: East Islip Public Library rding to present owner, William Bendernagel, structure has been used First National Bank of East Islip; Men's Club on 2nd floor; Wixa Pond Art League; Library; offices. ently occupied by Wetherell/Kramer, Lawyers and Bendernagel	
SIGN 19. 20. 1925 June Acco: for:	NIFICANCE DATE OF INITIAL CONSTRUCTION: 1925 ARCHITECT: BUILDER: HISTORICAL AND ARCHITECTURAL MPORTANCE: : First National Bank of Islip 1961-June 1967: East Islip Public Library rding to present owner, William Bendernagel, structure has been used First National Bank of East Islip; Men's Club on 2nd floor; Wixa Pond Art League; Library; offices. ently occupied by Wetherell/Kramer, Lawyers and Bendernagel ciates, Real Estate.	
SIGN 19. 20. 1925 June Acco: for:	NIFICANCE DATE OF INITIAL CONSTRUCTION: BUILDER: BUILDER: East HISTORICAL AND ARCHITECTURAL MPORTANCE: : First National Bank of Islip 1961-June 1967: East Islip Public Library rding to present owner, William Bendernagel, structure has been used First National Bank of East Islip; Men's Club on 2nd floor; Wixa Pond Art League; Library; offices. ently occupied by Wetherell/Kramer, Lawyers and Bendernagel	
SIGN 19. 20. 1925 June Acco: for:	NIFICANCE DATE OF INITIAL CONSTRUCTION: 1925 ARCHITECT: BUILDER: HISTORICAL AND ARCHITECTURAL MPORTANCE: : First National Bank of Islip 1961-June 1967: East Islip Public Library rding to present owner, William Bendernagel, structure has been used First National Bank of East Islip; Men's Club on 2nd floor; Wixa Pond Art League; Library; offices. ently occupied by Wetherell/Kramer, Lawyers and Bendernagel ciates, Real Estate.	
SIGN 19. 20. 1925 June Acco: for:	NIFICANCE DATE OF INITIAL CONSTRUCTION: 1925 ARCHITECT: BUILDER: HISTORICAL AND ARCHITECTURAL MPORTANCE: : First National Bank of Islip 1961-June 1967: East Islip Public Library rding to present owner, William Bendernagel, structure has been used First National Bank of East Islip; Men's Club on 2nd floor; Wixa Pond Art League; Library; offices. ently occupied by Wetherell/Kramer, Lawyers and Bendernagel ciates, Real Estate.	
SIGN 19. 20. 1925 June Acco: for:	NIFICANCE DATE OF INITIAL CONSTRUCTION: 1925 ARCHITECT: BUILDER: HISTORICAL AND ARCHITECTURAL MPORTANCE: : First National Bank of Islip 1961-June 1967: East Islip Public Library rding to present owner, William Bendernagel, structure has been used First National Bank of East Islip; Men's Club on 2nd floor; Wixa Pond Art League; Library; offices. ently occupied by Wetherell/Kramer, Lawyers and Bendernagel ciates, Real Estate.	
SIGN 19. 20. 1925 June Acco: for: Preso	NIFICANCE DATE OF INITIAL CONSTRUCTION: 1925 ARCHITECT: BUILDER: East HISTORICAL AND ARCHITECTURAL IMPORTANCE: : First National Bank of Islip 1961-June 1967: East Islip Public Library rding to present owner, William Bendernagel, structure has been used First National Bank of East Islip; Men's Club on 2nd floor; Wixa Pond Art League; Library; offices. ently occupied by Wetherell/Kramer, Lawyers and Bendernagel ciates, Real Estate. map: 2 story structure is First National Bank	
SIGN 19. 20. 1925 June Acco: for: Preso	NIFICANCE DATE OF INITIAL CONSTRUCTION: 1925 ARCHITECT: BUILDER: East HISTORICAL AND ARCHITECTURAL MOPORTANCE: : First National Bank of Islip 1961-June 1967: East Islip Public Library rding to present owner, William Bendernagel, structure has been used First National Bank of East Islip; Men's Club on 2nd floor; Wixa Pond Art League; Library; offices. ently occupied by Wetherell/Kramer, Lawyers and Bendernagel ciates, Real Estate. map: 2 story structure is First National Bank	
SIGN 19. 20. 1925 June Acco: for: Preso 1915	NIFICANCE DATE OF INITIAL CONSTRUCTION: 1925 ARCHITECT: BUILDER: East HISTORICAL AND ARCHITECTURAL MOPORTANCE: : First National Bank of Islip 1961-June 1967: East Islip Public Library rding to present owner, William Bendernagel, structure has been used First National Bank of East Islip; Men's Club on 2nd floor; Wixa Pond Art League; Library; offices. ently occupied by Wetherell/Kramer, Lawyers and Bendernagel ciates, Real Estate. map: 2 story structure is First National Bank SOURCES: Interview by telephone: Wm. Bendernagel, owner; 12 August 19 of Islip-An Early History. Friends of the East Islip Library.	
20. 1925 June According 1915	NIFICANCE DATE OF INITIAL CONSTRUCTION: 1925 ARCHITECT: BUILDER: East HISTORICAL AND ARCHITECTURAL MPORTANCE: : First National Bank of Islip 1961-June 1967: East Islip Public Library rding to present owner, William Bendernagel, structure has been used First National Bank of East Islip; Men's Club on 2nd floor; Wixa Pond Art League; Library; offices. ently occupied by Wetherell/Kramer, Lawyers and Bendernagel ciates, Real Estate. map: 2 story structure is First National Bank SOURCES: Interview by telephone: Wm. Bendernagel, owner; 12 August 19 of Islip-An Early History. Friends of the East Islip Library.	
SIGN 19. 20. 1925 June Acco: for: Preso 1915	NIFICANCE DATE OF INITIAL CONSTRUCTION: 1925 ARCHITECT: BUILDER: East HISTORICAL AND ARCHITECTURAL IMPORTANCE: : First National Bank of Islip 1961-June 1967: East Islip Public Library rding to present owner, William Bendernagel, structure has been used First National Bank of East Islip; Men's Club on 2nd floor; Wixa Pond Art League; Library; offices. ently occupied by Wetherell/Kramer, Lawyers and Bendernagel ciates, Real Estate. map: 2 story structure is First National Bank SOURCES: Interview by telephone: Wm. Bendernagel, owner; 12 August 19 of Islip-An Early History. Friends of the East Islip Library. 967, p. 154 , E. Belcher. Atlas of the Ocean Shore of Suffolk County, L.L.	
20. 1925 June Acco: for: Press 1915	NIFICANCE DATE OF INITIAL CONSTRUCTION: 1925 ARCHITECT: BUILDER: East HISTORICAL AND ARCHITECTURAL MAPORTANCE: : First National Bank of Vislip 1961-June 1967: East Islip Public Library rding to present owner, William Bendernagel, structure has been used First National Bank of East Islip; Men's Club on 2nd floor; Wixa Pond Art League; Library; offices. ently occupied by Wetherell/Kramer, Lawyers and Bendernagel ciates, Real Estate. map: 2 story structure is First National Bank SOURCES: Interview by telephone: Wm. Bendernagel, owner; 12 August 19 of Islip-An Early History. Friends of the East Islip Library. 9. F. Belcher. Atlas of the Ocean Shore of Suffolk County, L.I. THEME: Westerly Section. Brooklyn-Manhattan, 1915.	
20. 1925 June Acco: for: Press 1915	NIFICANCE DATE OF INITIAL CONSTRUCTION: 1925 ARCHITECT: BUILDER: East HISTORICAL AND ARCHITECTURAL MAPORTANCE: : First National Bank of Vislip 1961-June 1967: East Islip Public Library rding to present owner, William Bendernagel, structure has been used First National Bank of East Islip; Men's Club on 2nd floor; Wixa Pond Art League; Library; offices. ently occupied by Wetherell/Kramer, Lawyers and Bendernagel ciates, Real Estate. map: 2 story structure is First National Bank SOURCES: Interview by telephone: Wm. Bendernagel, owner; 12 August 19 of Islip-An Early History. Friends of the East Islip Library. 9. F. Belcher. Atlas of the Ocean Shore of Suffolk County, L.I. THEME: Westerly Section. Brooklyn-Manhattan, 1915.	
20. 1925 June Acco: for: Press 1915	NIFICANCE DATE OF INITIAL CONSTRUCTION: 1925 ARCHITECT: BUILDER: East HISTORICAL AND ARCHITECTURAL IMPORTANCE: : First National Bank of Islip 1961-June 1967: East Islip Public Library rding to present owner, William Bendernagel, structure has been used First National Bank of East Islip; Men's Club on 2nd floor; Wixa Pond Art League; Library; offices. ently occupied by Wetherell/Kramer, Lawyers and Bendernagel ciates, Real Estate. map: 2 story structure is First National Bank SOURCES: Interview by telephone: Wm. Bendernagel, owner; 12 August 19 of Islip-An Early History. Friends of the East Islip Library. 967, p. 154 , E. Belcher. Atlas of the Ocean Shore of Suffolk County, L.L.	

840

Islip Village is one of the beauty spots on the south shore within commuting distance of New York City. In addition to the permanent population there is a large summer colony, consisting of many well-known families.

Islip is on the outskirts of the pine forest belt of Long Island, the fragrance

of which is wafted by the breezes from all directions.

The Merrick Road, the main thoroughfare from New York, is the main street of the village, along which are well-kept residences, shops and markets. One of the principal industries of the native inhabitants is oystering.

The town has a water plant, a prosperous bank, newspaper, yacht club and social organizations, three churches, namely, Episcopal, Presbyterian and Methodist; also a fine library and school.

To the east of Islip, and adjoining it as one, is the village of East Islip, a quaint, snug and homelike place of many cozy cottages, neat shops, fronted by cement sidewalks and curbs. The village has two churches, a national bank electric light, and two schools, as well as a public park and a bathing pavilion.

which add much to the summer pleasures enjoyed.

"The Islip Press," published by the E. I. Gorton Co., was founded on May 28, 1912, as a small monthly publication, and was published monthly until July, 1918, when it was started as a four-page weekly. It has continued to be a four and six-page weekly from that time. The founder was Edward I. Gorton, and his partner in the business was his daughter Martha. In 1922, failing health caused Mr. Gorton to retire and his son, Winfield B., purchased his father's interest and continued the business with his sister until his death occurred on January 24, 1924, since which time the business is owned and has been conducted by Miss Gorton.

In 1840, the Lake House in Islip was a noted resort. Its suppers were presided over by mine host Amos Stellenwerf, and fish and game were served in every style. Every variety of fish and wild fowl was to be found along the numerous streams and the bay four miles wide leading to the ocean. Deer frequented the neighboring woodlands. Trouting parties went to Lake Wingawhauppange and Champlin Creek while drives were taken to Smithtown, Brookhaven and Huntington.

Sayville is the center of the oyster industry of the Great South Bay and is the chief shipping point for the world-famous "Blue Points." Nearby is one of the largest and most famous wireless stations in the world, now controlled by the United States Government (q. v.).


Sayville has every opportunity for healthful recreation and social enjoyment and its location on the shore of the Great South Bay affords every facility for boating, bathing, fishing, shooting, and other outdoor sports. A ferry runs is

Cherry Grove on the Great South Beach twice daily.

It maintains numerous good-sized stores, among them one of the largest department stores on the Island; a prosperous national bank, two newspapers, of which has been established nearly forty years, and a score of hotels and famous restaurants on the shore of the Great South Bay, noted for their curil lent cuisine. The village has electric lights, gas mains, street water, a equipped fire department, and churches representing the Methodist, Congressional, Episcopal, German Lutheran, and Roman Catholic denominations. It has a finely equipped high school, which ranks with the best; a parochial school, a private school for young pupils and a public library.

It is 52.1 miles from New York.

H.I. Hazelton, The Boroughs of Brooklyn and Queens, Counties of Nassau and Suffolk, Lewis Publishing Co., vol. II, 1925.



its abit ing,

i to Side ted, of

nily. oad reat er".

ting and

k a

tate

Cut-

ntry

d a

lans

 Fred

and

ated

ling,

k a

the

asis

the , of nen-

that

The First National Bank of East Islip built in 1925

History of First National Bank of East Islip

On October 31, 1908, at a meeting in the Somerset House in East Islip, a famous hunting lodge and hotel of its time, seventy-seven citizens of East Islip and vicinity signed the following statement: "Each of us subscribes for shares of the proposed First National Bank of East Islip at \$125 per share and have paid our first installment of five dollars to the First National Bank of Farmingdale. . . ."

On January 20, 1909, the Comptroller of the Currency issued charter No. 9322. The bank commenced operations with two officers and one bookkeeper in a small rented store, since demolished, on the southwest corner of Merrick Road and Harrison Avenue, the former Baumgartner Building, now part of the St. Mary's Roman Catholic Church property.

The bank prospered, and, in 1925, moved to a building on the corner of Harrison Avenue and Main Street, the building that housed the East Islip Public Library from June 1961 to June 1967.

The bank owned approximately six acres of land, formerly known as the Silver Fox Farm, in East Islip. In 1960 this property became the site of the present bank building. The bank has grown, not only in physical size but in number of employees: from three in 1909 to seventy-six in 1967. The number and variety of services have also increased. Today the bank is one of the fastest growing independent country banks in the vicinity.

East of Islip, 1969

June 22, 1967

A BRIEF HISTORY OF EAST ISLIE

[slip Bulletin- Photostat

BRIEF MISTORY OF EAST ISLIP

'Fide sed cum vide' (Trust but look out in whom) is the motto on the Nicoli out of arms and crest. This was bestowed in 1467 and confirmed in 1601 n the "raigne of souveraigne Lady Elizabeth by the grace of God Queen of England, France & Ireland, Defender of the Faith' ...

The Nicoll family were of Engish ancestry, influential men who articipated in the early Colonial istory of New York. Matthias icall was the first Secretary of he Province of New York, lawyr. judge and compiler of the furnous "Duke's Laws" of the Province of New York, His only surviving son, William Nicoll was granted the first patent for land within the Town of Islip, He was a successful lawyer who entered a career in public service when he vas appointed Register of the Court of Admiralty in 1683. In 1697 ho was commissioned Attorney General of New York by Governor Dongan. On November 29, 1683, Winnaquaheagh, Sachem of the Conetquot Indians sold to "William Nicolls of the City of New York, Gent," the neck west of the river Conetquat (now more generally known as Great River) on which Nicoll and his descendonis made theirhome. Altogether Welliam Nicoll secured four patents -- the last purchased on September 20, 1697. He built his estate Islip Grange, named for the Nicol" ancestral home in Northampshire, England, when he was denied a seat as a non-resident representative of Suffolk County to the Colonial Assembly in 1701. From October 20, 1702 until his death he represented Suffolk County in the Colonial Assembly. serving as speaker of the house for many years. It is probable that the earliest Nicoll residence stood on the large neck of land known as Nicolls Neck on the grounds of Heckscher State Park.

The original Nicoll grant was. about 51,000 acres and was larger than any of the patents on Long Island. It was situated on the south side of Long Island between Islip and Patchogue and extended inland to the center of the Island embracing Lake Ronkonkoma and the present villages of Bayport. Sayville, Oakdale, Great River and East Islip / but not the village of Islip. Andrew Gibb, a genthemen, and originally a tenant farmer and friend of William Nicoli became patentee of the present village of Islip on March 25, 1692. Perhaps their friendship developed when Andrew Gibb succeeded William Nicoll as Clerk of Ousens County - Nicoll was Clerk in 1683. On February 17, 1701 William Nicoll and Andiew Gibb drew up an agreement concerning their equal ownership and expense in a grist mill and halling mill that they had built on Winanhappague River (on Gibb's side), each being entitled to buy out the other for \$200.

For 223 years, the Nicoll family owned property in the Islip area. In the nineteenth century the estate was partitioned between William Nicoll, seventh and last owrer of the Islip estate and Frances Louisa Nicoll, wife of

Gneral William H. Ludlow The Conetquot (or Great River) brmed the line of division. By 1849 the Nicoll property had dwindled to 40,000 acres and by 1906 the executors of Mr. Nicoll's estate sold the last 1100 acres. This terminated the entailment of seven generations of a family outstanding for their service to their town, to their country and to their church.

Community Needs

In the course of time the community expanded. The East Islip Postoffice, established on January 16, 1890 gave East Islip its official name. Formerly it had been called "east of Islip."

From the original one-room school,the East Islip school enrollment increased through the years. In 1885, \$8100 was appropriated for a three room building and \$500 for two acres of landon South Country Road (today's Main Street). Between 1892 to 1902 additional rooms were added so that by 1905 it had grown to a nine room school. In 1924 the district approved the construction of the present three story building. It was with these new facilities that East Islip began to offer a full four year high school program. The impact of home development caught up with East Islip and this increase in population resulted in further school construction. The District at present consists of a Senior High School, a Junior High School and five elementary schools.

There are two private schools in East Islip. St. Mary's School was opened in September 1914 under the tutelage of the Sisters of Notre Dame, Recently the Parish built a new 24 classroom school to accompdate the 1100 students enrolled. In 1941 the Hewlett School moved from Hewlett Park, Long Island to "Woodland" the Aymar Johnson estate on Suffolk Lane in East Islip. The original purpose of the school was to educate young ladies to take their place in society. Today students are educated from preschool through high school

> Water France DUBLIC LIBRARY THE N. Y.

Places of Worship

St. John's Episcopal Church in Oakdale is included in this history of East Islip because it was built in 1765 on the property of "Lawyer" or "Clerk" William Nicoll, grandson of the Patentee. This is the oldest church on the south shore of Long Island. William Nicoll, the seventh and last owner of Islip Grange gave the land on the Emanual Episcopal Church in Great River was founded in 1862. He is buried in the cemetery close to the Church: On November 5, 1879, a small group of East Islip and Islip Roman Catholics purchased the old St. Mark's Episcopal Church

building for \$510.00 and moved it to its present site on the Main Street of East Islip. This is now St. Mary's Hall. The cornerstone of St. Mary's Church was laid on March 25, 1901. There are 3500 families in St. Mary's parish today. The Christ Lutheran Church in Islip Terrace was organized by 20 persons who signed the charter in February 1915. Serv= ices (in German) were held each Sunday afternoon in a building which was a reconverted chicken coop on the property donated by Richard Wolpert, Sr. The first Sunday school was organized in Februry 1915. There are now four additional places of worship in the East Islip area. They are: The East Islip Christian Reformed Church, the Full Gospel Assmebly, the Congregation of Jehovah's Witnesses and B'nai Israel Temple.

Expansion

Whether the accumulation of large tracts of land by a few own-

ers was responsible for the slow increase in the population of Islip is not known. There were only 31 freeholders at the first Islip Town Meeting held the first Tuesday in April 1720. By 1790 the population of Islip was 609 however, it rose from 1909 in 1840 to 11,073 in 1890. The Southside Railroad reached Islip in 1868, and this convenience, together with the new resort hotels no: coubt attracted many new people to the Great South Bay, Prior to the 1860's, Eliphalel Snedecor was the proprietor of Snedecor's Inn - on the grounds of the well-

(Continued on page 18)'

known South Side Sportsman: Club in Oakdale. There were three prominent hotels in Fas Islin - The Pavillon, with accomodations for 125 guests and stable room for 50 horses, the Lake House, built in 1856 and known for its fine cuisine, and the Somerset House, opened about 1814.

It was at a meeting in the Somerset House on October 31, 1905 that 77 citizens of East Isli: jet to request a charter for a local bank. On January 20, 1909, the First National Bank of East Islig commenced operations with two officers and one backers to in a small rented store on the corner of Harrison Avenue and Main Street. This pictory row is part of St. Mary's School, in 1925 the Bank moved across the greet to the opposite corner. In

1960 a spacious modern building with ample parking was constructed. It is located on the north side of Main Street near the Junior High School on landformerly known as the Silver Fox Farm. Today the Bank is one of the fastest growing independent ecantry Banks.

In (1960 the East Jelip Public Library offened its doors for the first time in the old East Islip Back building at Harrison Avenue and Main Street

15/16 Buildfin

EAST ISLIP PUBLIC LIBRAT PAMPHLET FILE