
		BUILDING-STRUCTURE INVENTORY FORM	FOR OFFICE USE ONLY
DAD.	ALCREATION AND A	NYS OFFICE OF PARKS, RECREATION & HISTORIC PRESERVATION	UNIQUE SITE NO. 10305.000 62
500		DIVISION FOR HISTORIC PRESERVATION	SERIES
OFFIC	New YORK STATE \$ (518) 474-0479		NEG. NO
		YOUR NAME: <u>Mr. Carmine Macedonio</u>	DATE December 30, 1991
		YOUR ADDRESS: 212 West Main Street	TELEPHONE:(516) 589-3160
			-
		ORGANIZATION (if any): St. Lawrence School	
		* * * * * * * * * * * * * * * * * * * *	
• • • • • • • • • • • • • • • • • • •			
		IDENTIFICATION 1. BUILDING NAME(S): <u>St. Lawrence School</u>	
		2. COUNTY: <u>Suffolk</u> TOWN/CITY: <u>S</u>	
		3. STREET LOCATION: <u>212 West Main Street</u>	
		4. OWNERSHIP: a. public b. private 🖾	ала <u>на страна и на страна и</u> К
		5. PRESENT OWNER: <u>St. Lawrence Church</u>	DDRESS 27 Handsome Avenue
		6. USE: Original: <u>School</u> P	
		7. ACCESSIBILITY TO PUBLIC: Exterior visible fro	m nublic road: Yes \overline{X} No
		Interior accessible	: Explain
		DESCRIPTION	
		8. BUILDING a. clapboard b. stone	c. brick 🖾 d. board and batten 🗌
		MATERIAL: e. cobblestone f. shingles	g. stucco 🔲 other:
		9. STRUCTURAL a. wood frame with interlocking	
		SYSTEM: b. wood frame with light memb	bers
		(if known) c. masonry load bearing walls 🕅	
		d. metal (explain)	
		e. other	
		10. CONDITION: a. excellent $[X]$ b. good $[]$ c.	fair 🗌 d. deteriorated 🗌
		11. INTEGRITY: a. original site 🗷 b. moved 🗋	
		c. list major alterations and dates (if	known):

12. PHOTO:

13. MAP:

26.

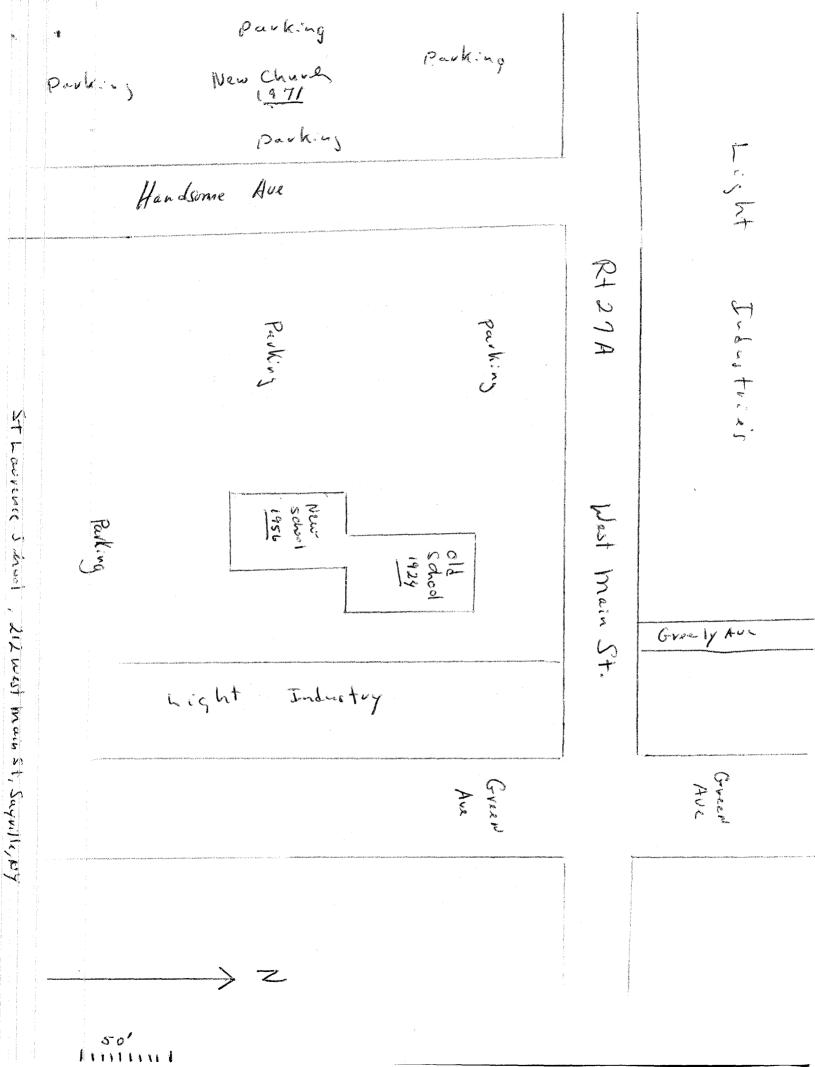
1724





14.	THREATS TO BUILDING: a. none known 🖾 b. zoning 🗆 c. roads 🗔
	d. developers \Box e. deterioration \Box
	f. other:
15.	
15.	a. barn b. carriage house c. garage
	d. privy \Box e. shed \Box f. greenhouse \Box
	g. shop \Box h. gardens \Box
	i. landscape features: <i>small shrubs</i>
	j. other: <u>adjacent buildings modern; see # 17</u>
16.	SURROUNDINGS OF THE BUILDING (check more than one if necessary):
	a. open land D b. woodland D
	c. scattered buildings
	d. densely built-up 🗌 e. commercial 🖾
	f. industrial 🗖 g. residential 🖾
	h. other:
	그는 것 같은 것 같
17.	INTERRELATIONSHIP OF BUILDING AND SURROUNDINGS: West side; 3 acre parking lot. (Indicate if building or structure is in an historic district) East Side: Light Industry
	North side: Small commercial shops
	South side: 1 acre parking lot
18.	OTHER NOTABLE FEATURES OF BUILDING AND SITE (including interior features if known): The Cornerstone was sent in 1924. Some years later, 1956, an addition was made
	to the origninal school building comprised of an auditorium/gymnasium area
	plus 8 classrooms
	plus o classiooms
SIG	NIFICANCE
19.	DATE OF INITIAL CONSTRUCTION: 1924
	ARCHITECT: Frank Barylski
	ARCHITECTTTAIK DATGISK1
	BUILDER:
	DOILDER.
20	HISTORICAL AND ARCHITECTURAL IMPORTANCE: None to our knowledge.
20.	After the Diocese of Brooklyn established St. Lawrence the Martyr Parish in
	Sayville, 1895, the parish proceeded in 1924 to initiate construction of St.
	Lawrence School which was intended to be a parish facility consisting of 8
	,我们就是你们的你们,你们就是你们的你们,你们们就是你们的你们,你们们就是你们的你们,你们们就是你们的你们,你们们不是你们的你们,你们们不是你们的你们,你们们不能
	classrooms.
	n bener en sterne stationen en
21.	SOURCES: No publications in regard to site of school building.

22. THEME:

Ç







OID Building

